

DISCLAIMER

This presentation is prepared by GTA Resources and Mining Inc. (GTA or GTA.V) management and GTA is solely responsible for content and format. Robert Duess, P.Geo., is a non-independent Qualified Person and has compiled this presentation from publicly available industry information, NI43-101 compliant technical reports and new releases with specific underlying Qualified Persons as set out in the releases and reports. Industry Information has been compiled from publicly available sources and may not be complete, up to date or reliable. Forward looking statements may differ materially from actual events. Please see complete information on Sedar (www.sedar.com).

This presentation is for information purposes only and is not a solicitation. Please consult the Company for complete information and a Registered Investment Representative prior to making any investment decisions. This presentation reports on the technical details of the Company's projects up to February, 2014 and provides a guide to the Company's potential future activities and use of funds. There can be no assurance that the Company objectives will be achieved.

This presentation also refers to historic geological resources – identified by an asterik * in the text – these resources are historic in nature and pre-date the implementation of Canadian National Instrument 43-101. Neither the Canadian nor the US Securities and Exchange Commission recognize the reporting of historic resources. They are considered conceptual in nature. It cannot be assumed that all or any part of geological resources will ever be upgraded to a higher category. INVESTORS ARE CAUTIONED NOT TO ASSUME THAT PART OR ALL OF GEOLOGICAL RESOURCES EXISTS, OR ARE ECONOMICALLY OR LEGALLY MINEABLE. They are included herein solely for historic context and completeness.

The TSX Venture Exchange has not reviewed and does not accept responsibility for the accuracy or adequacy of this presentation, which has been prepared by management. There can be no assurance that any of the assumptions in the resource estimates will be supported by a Pre-feasibility or Feasibility Study or that any forward looking event will come to pass. The data is incomplete and considerable additional work will be required to complete further evaluation, including but not limited to drilling, engineering and socio-economic studies and investment.

This presentation contains information with respect to adjacent or similar mineral properties in respect of which the Company has no interest or rights to explore or mine. Readers are cautioned that the Company has no interest in or right to acquire any interest in any such properties, and that mineral deposits on adjacent or similar properties are not indicative of mineral deposits on the Company's properties. Past performance is no guarantee of future performance and all investors are urged to consult their investment professionals before making an investment decision. Investors are further cautioned that past performance is no guarantee of future performance.

CORPORATE STRUCTURE

(as of March 1, 2014)

Issued and Outstanding: ~26.7 M

Inside Group: ~7.0 M

Balmoral Resources: ~3.1 M

Stock Options: ~1.6 M

Fully Diluted: ~28.3 M

Current Price: ~\$0.12

Cash ~\$1.2 M

GTA is a Canadian based mineral exploration company with an experienced management team, strong balance sheet and three quality projects:

NORTHSHORE:

- Resource estimate at a 0.5 g/t Au cutoff:
 - •Indicated 391,000 oz (12,360,000 tonnes at 0.99g/t)
 - •Inferred 824,000 oz (29,580,000 tonnes at 0.87 g/t)
- •GTA has earned a 51% interest (subject to notification) and has option to go to 70%
- •Patented mining and surface rights, located between Thunder Bay and Hemlo
- Economics of both bulk tonnage mine and custom milling higher grade near-surface mineralization being evaluated

IVANHOE OPTION

- 100 sq km property between Timmins Gold Camp and Borden Lake
- Existing gold trends, showings and soil anomalies along extensions of Porcupine Destor Break and the Borden Lake trend
- New emphasis on this area, post Borden Lake discovery
- Exploration program scheduled for summer 2014

AUDEN PROJECT

- 280 sq km property immediately south of Zenyatta graphite deposit
- Clay covered under-explored greenstone belt and ultramafic intrusive complex
- airborne EM follow-up for graphite, gold, base metals and Ni/PGM



Trans Canada Highway

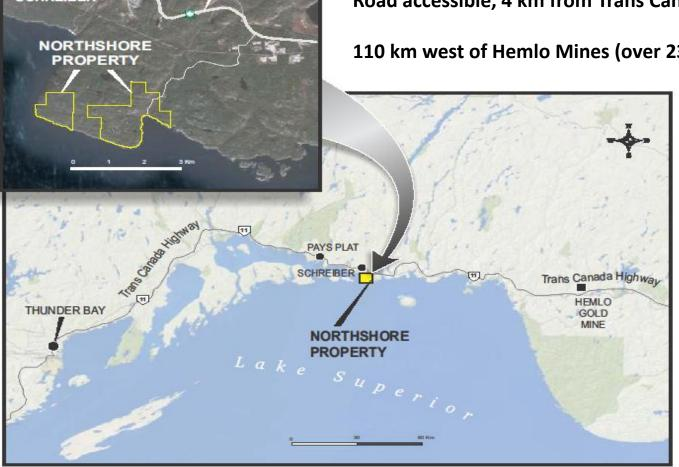
NORTHSHORE PROPERTY

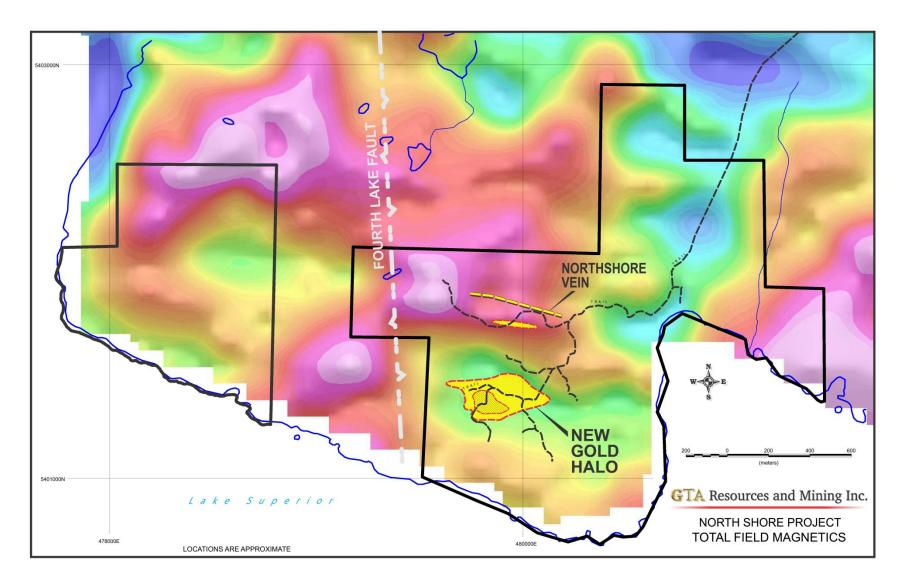
5 patented, 2 unpatented mining claims (3.3 sq km)

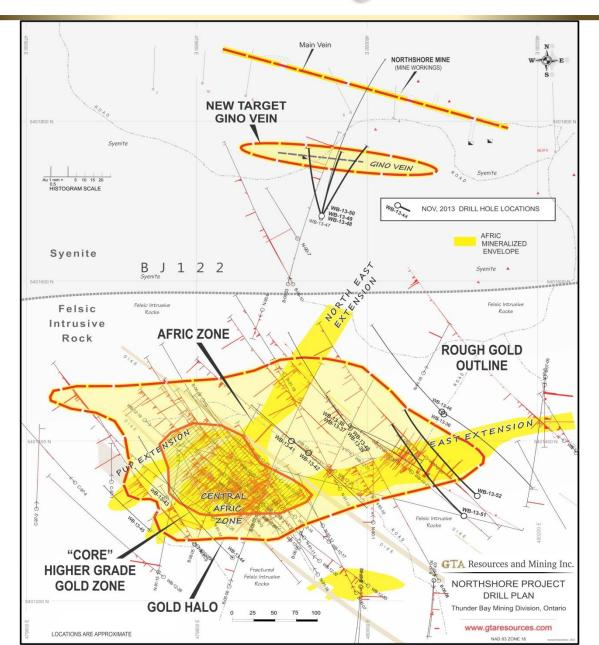
Hemlo-Schreiber Greenstone Belt /Abitibi Greenstone

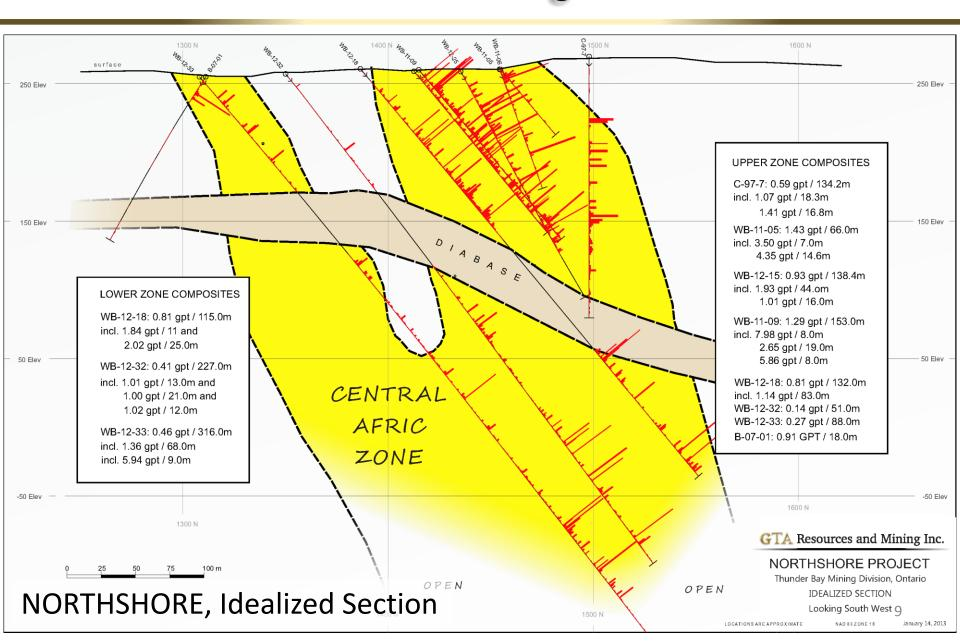
Road accessible, 4 km from Trans Canada Hwy

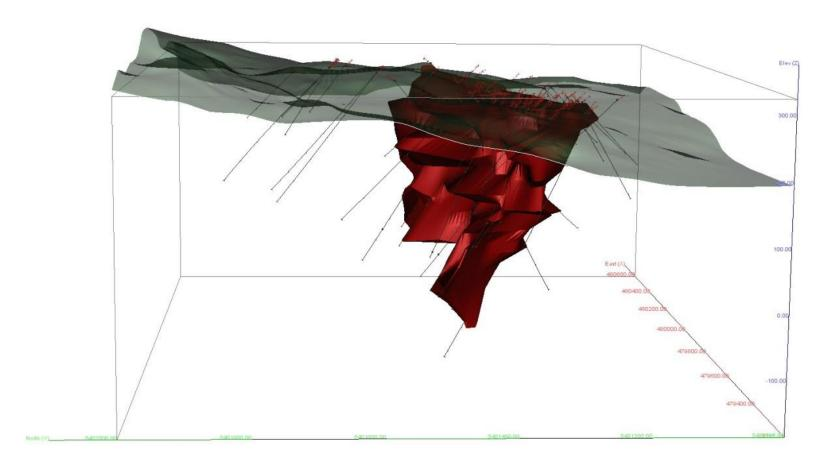
110 km west of Hemlo Mines (over 23 M oz since 1984)



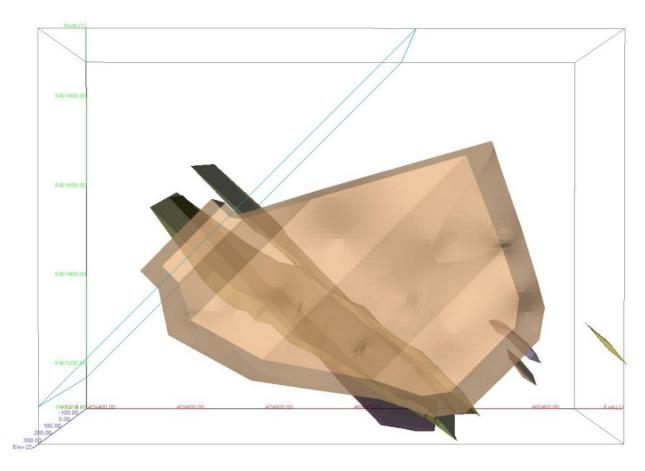








Plan view showing Isometric view looking east showing mineralized solid in red, surface topography in grey and drill hole traces.



Plan view showing modelled dykes cutting through the mineralized solid.

INDICATED RESOURCE

Cut Off Grade (g/t	Tonnage	Gold Grade (g/t)	Contained Ounces
Au)			
020	27,980,000	0.61	549,000
0.50	12,360,000	0.99	391,000
0.80	6650,000	1.28	275,000
1.20	2,560,000	1.78	147.000

INFERRED RESOURCE

Cut Off Grade (g/t	Tonnage	Gold Grade (g/t)	Contained Ounces
Au)			
0.20	63,490,000	0.58	1,184,000
0.50	29,580,000	0.87	824,000
0.80	12,090,000	1.22	472,000
1.20	4,210,000	1.73	233,000



NORTHSHORE, Higher Grade Central Zone



NORTHSHORE PROPERTY SUMMARY

- 52 drill holes (11,390 m) completed since fall 2011 in 4 phases
- Total expenditures to date approx \$2.5 million
- Will vest at 51% interest. Option to go to 70% for additional expenditures
- Results delineate a porphyry style gold system (Afric Zone)
- 43-101 compliant gold resource at a 0.5 g/t cutoff calculated at 391,000 oz indicated and 824,000 inferred for main Afric Zone and includes a "central higher grade core"
- Metallurgy, base line environmental and scoping study planned

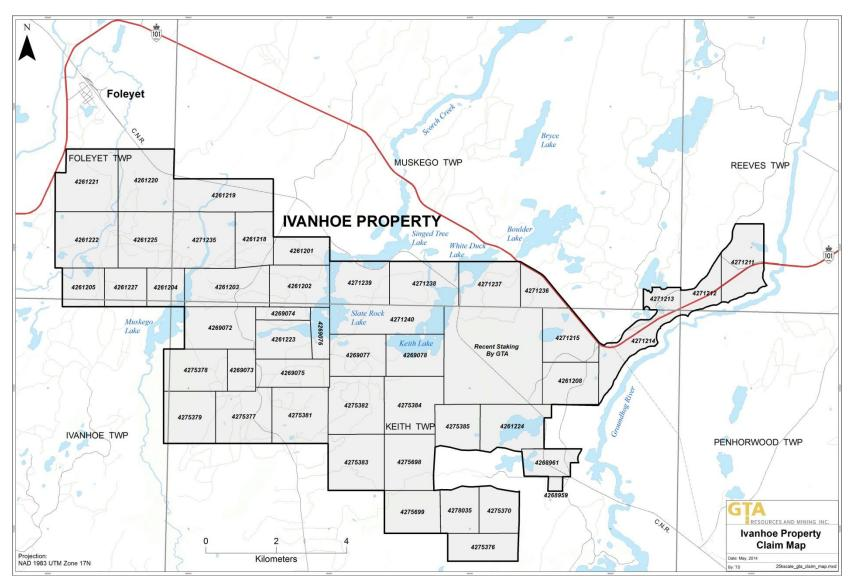


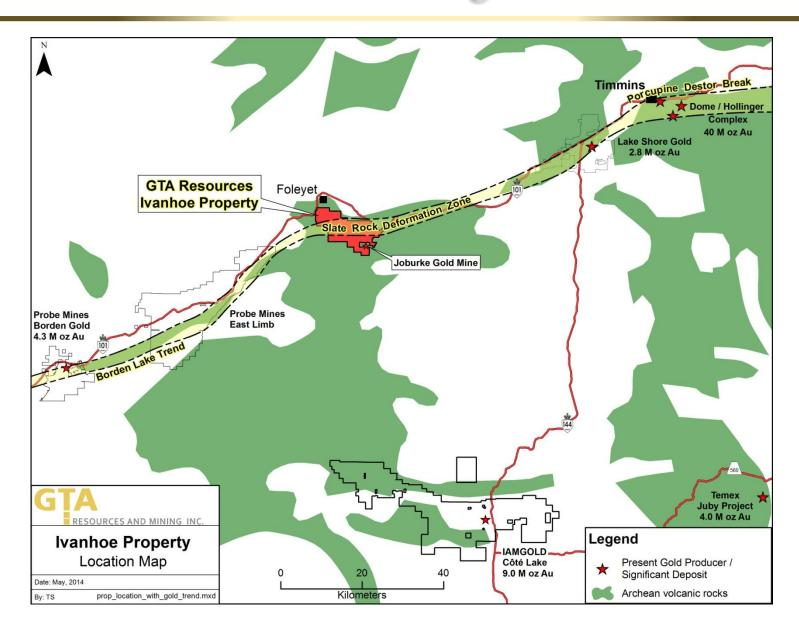
IVANHOE PROPERTY

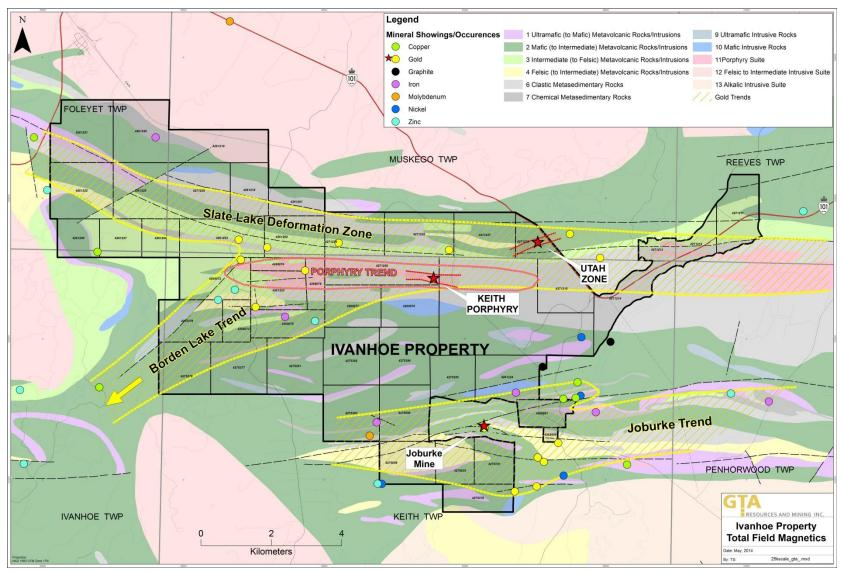


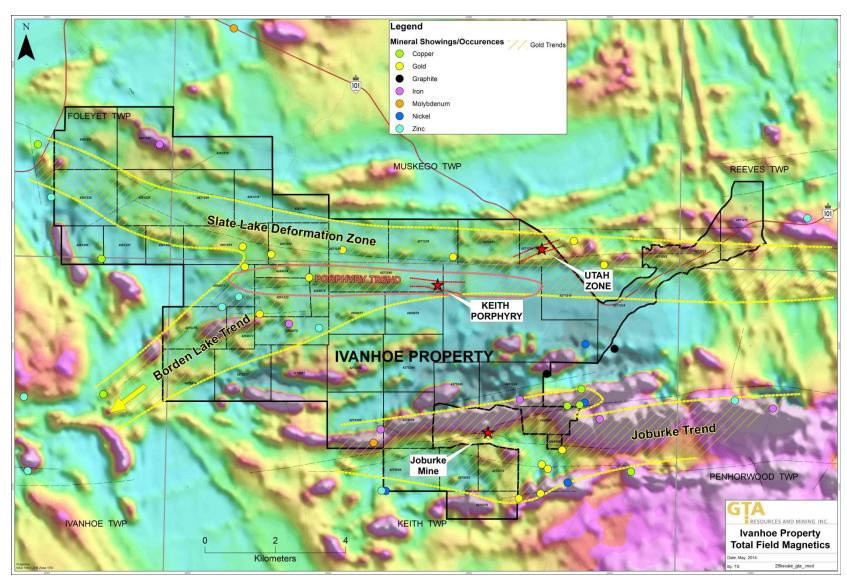
IVANHOE PROPERTY

- Option agreement with local Timmins prospectors whereby GTA to earna 100% interest subject to a 3% NSR (GTA can purchase half the NSR)
- 100 sq km property located on southwest extension of Porcupine-Destor Fault and northeast extension of Borden Lake trend
- Property is underlain by altered mafic volcanics, ultramafics, Temiskaming style conglomerates and felsic porphyries
- Hosts a number of gold showings, trends and soil anomalies open for testing
- Claims surrounds the Joburke Gold Mine –past production of 50,000 ounces Au
- Last worked in the 1990's there has been very little detailed exploration for lower grade bulk tonnage type gold systems
- A number of base metal (Zn, Cu, Ni) targets on the claims
- Excellent data base of airborne EM and Magnetics, geology, assessment work compilation and government geochemistry surveys.
- Initial approach will be low cost boot and hammer prospecting





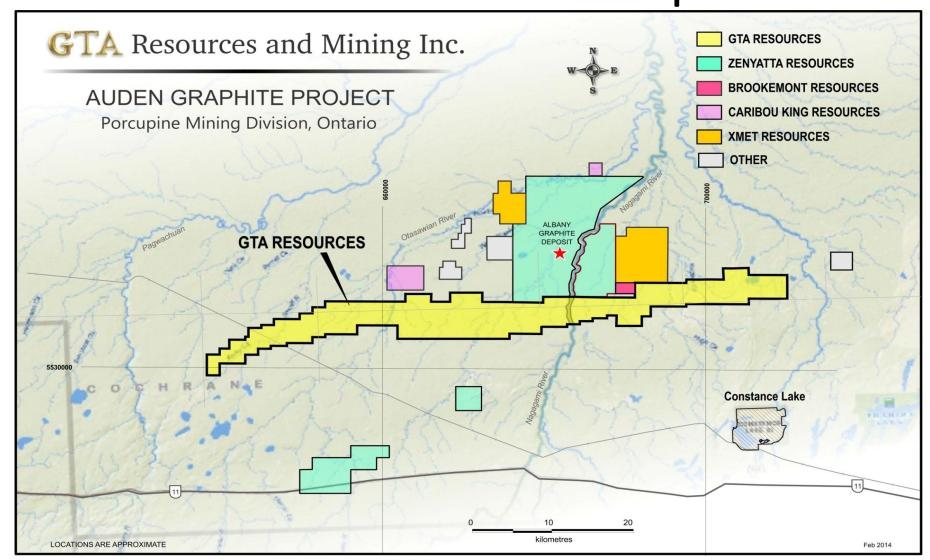


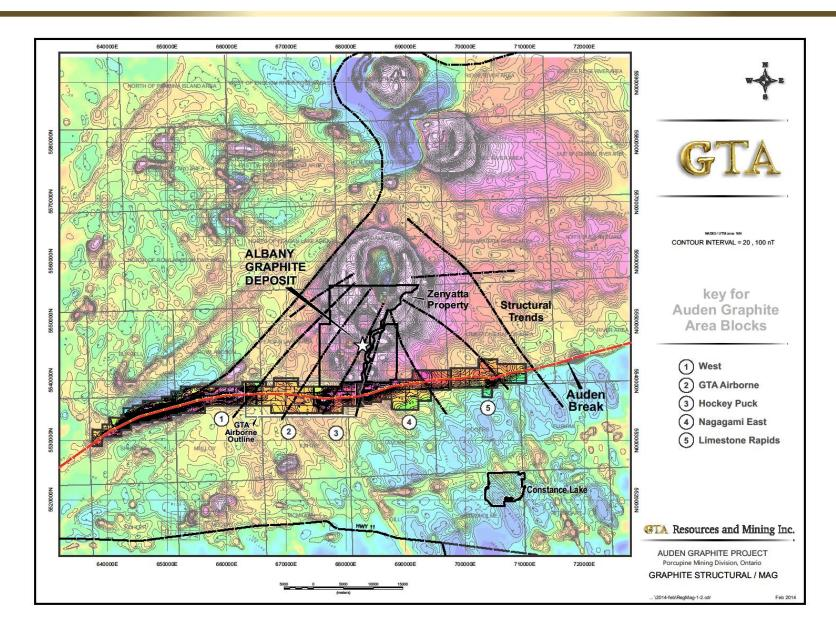


AUDEN PROPERTY



Claims location map





AUDEN GRAPHITE

LAND POSITION AND LOCATION

- Originally staked in 2007, the claims targeted the clay-covered Auden Greenstone Belt for its Gold-Copper-Nickel-PGE potential
- Property now consists of 1748 claim units covering approx 280 sq. km.
- Located 20 km north of the Trans-Canada, between Hearst and Longlac in northern ON

ZENYATTA'SS NEW HIGH PURITY GRAPHITE DISCOVERY

- Zenyatta's recently discovered vein-type graphite deposit (Albany Deposit)
- The new discovery is located 5.5 km north of the GTA claims.
- Discovery made while testing airborne EM conductor for Cu-Ni mineralization in Proterozoic aged ultramafic intrusive rocks

GTA TARGETS AND EXPLORATION PROGRAM

- -GTA recently completed airborne EM and Magnetics over the entire property
- -Five targets tested in Central part of claims (Hockey Puck) conductivity caused by either clay, sulphides or graphitic sedimentary units
- A number of airborne EM targets have had ground surveys completed and remain untested
- Gov't permits and Exploration Agreement with First Nations in place

2014/2015 Budget Estimates

NORTHSHORE

-Metallurgy 25,000
-Environmental Baseline 75,000
-Scoping 50,000
-Detailed in-fill drilling 250,000

-TOTAL \$400,000

IVANHOE

-Compilation 40,000
-Prospecting/geochemistry 150,000
- Grid work, trenching 100,000
-Diamond drilling 250,000

-TOTAL \$540,000

AUDEN

-Target testing (EM) <u>100,000</u>

-TOTAL \$100,000

TOTAL FIELD BUDGET

\$1,040,000

GTA Resources Management

Wayne Reid, B.Sc., P.Geo., Chief Executive Officer and Director

Robert Duess, B.Sc., P.Geo., Vice President Exploration and Director

Brian Crawford, CA, Chief Financial Officer and Director

Birks Bovaird, B.A., Director and Chair

Stephen Stares, Director

James MacIntosh, B.Sc., Director

Clinton Barr, B.Sc., P.Geo., Director

Peter M. Clausi, B.A., J.D., General Counsel

contacts:

President & CEO: Wayne Reid wreid@gtaresources.com 709-699-1733

VP Exploration: Robert Duess rduess@gtaresources.com 613-453-7947



www. gtaresources.com

GTA Resources and Mining Inc. 855 Brant Street Burlington, Ontario L7R 2J6 289-288-3255